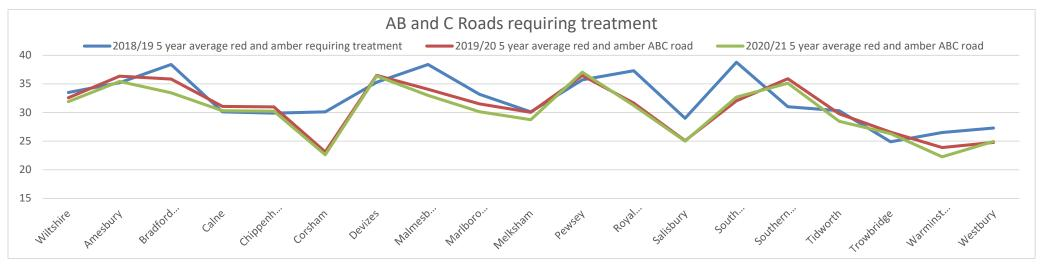
## Wiltshire Highways Maintenance Programme 2022/23 - 2026/27

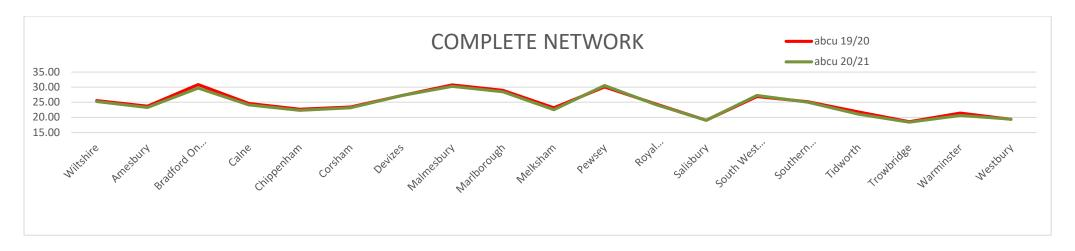
Corsham Area Board Rev 1



### **CURRENT CONDITION BY AREA BOARD**



TOTAL % OF THE ADOPTED NETWORK REQUIRING MAINTENANCE



A 5 year average is used to monitor the condition of the network due to the surveying regime of undertaking a 50% network length

The graphs show that even with a deteriorating network the targeted maintenance schemes are generally improving the overall condition of the roads within Wiltshire, a rolling 5 year programme and funding process is designed to allocate resources to those areas with a higher percentage of poor roads based on their network length.

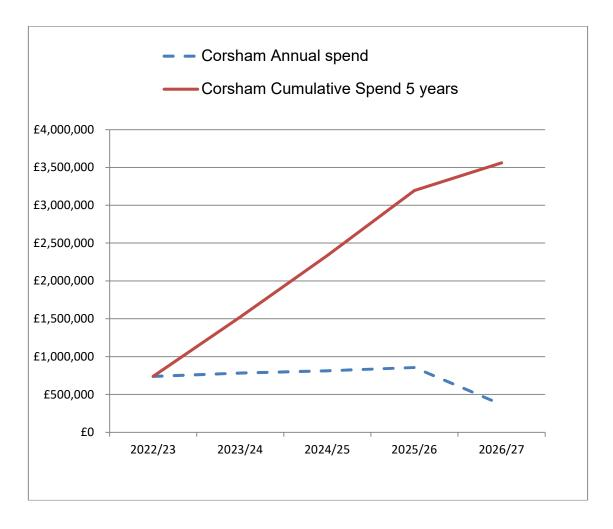
The target is for all area boards to be at the same low level of around 20% of the network requiring some form of maintenance

### Spend profile

	Corsham Annual spend	Corsham Cumulative Spend 5 years
2022/23	£740,000	£740,000
2023/24	£783,645	£1,523,645
2024/25	£813,000	£2,336,645
2025/26	£857,000	£3,193,645
2026/27	£368,000	£3,561,645
total	£3,561,645	

£3,376,918 average 5-year Wiltshire area board budget NOTE THE BUDGETS MAY BE SIGNIFICANTLY ALTERED

CONDITION 5-year average red and amber requiring treatment	Wiltshire	Corsham
AB and C roads 2018/19	33.5	30.1
AB and C roads 2019/20	32.57	23.13
AB and C roads 2020/21	31.90	22.63
2019/20 Unclassified	18.50	23.70
2020/21 Unclassified	18.60	23.70



Some schemes have been postponed due to covid issues, i.e. if they are on the route to a vaccination centre or to a key industrial area, these works have been moved to 2022/2023, potential budget issues may mean they are delayed for longer The condition table is to be updated THE AREA BOARD CHANGES ARE IN PROGRESS

The following pages detail the schemes that have been considered in the 5 year plan,

CORSHAM AREA BOARD FF= FUTURE FUNDED

Road number	lifecycle number	General description	Description from	Description to	Treatment	Length	Year
C150	CORS_22_0001	CORSHAM ROAD	UC X-RDS THINGLY	A350 (LACOCK)	SURFACE DRESSING	1550	2022/23
C4	CORS_22_0003	LYPIATT ROAD PART TO HSE 20	DICKETTS ROAD	APPX HSE NO 20	SURFACING	300	2022/23
VARIOUS	CORS_22_0004	SPRINGFIELD CLOSE RUDLOE AND ALL SPURS INC GARAGE AREA	START	END	MICRO ASPHALT	415	2022/23
C4	CORS_22_0006	BULLS LANE (ONE WAY SECTION)	QUARRY HILL	A4	REQUIRES REVIEW	485	2022/23
UNCLASS	CORS_22_0007	THE LEY PLUS OXBOW	DEVIZES RD (A356) BOX	BULL'S LANE	SURFACE DRESSING	740	2022/23
C36	CORS_22_0005	POTLEY LANE AND UPPER POTLEY	30 MPH UPPER POTLEY	POCKERIDGE DRIVE (TRACK) OVER RAIL BRIDGE	SURFACE DRESSING	1170	2022/23
A4	CORS_23_0001	A4 BATH ROAD BOX	COUNTY BOUNDARY	40 MPH WEST OF BOX	SURFACE DRESSING	1500	2022/23
	T	1			ı	1	T
UC876907	CORS_22_0002	BROADMEAD	U3120 FROM B3353 CLOCKWISE	U3120 END CLOCKWISE SECTION	SURFACING	790	2023/24
VARIOUS	CORS_23_0003	BEECHFIELD RD AND ALL SPURS BRUNEL CL EAST WEST, KIRBY RD MAYO CL, MEADLAND & ELM GROVE	START 1ST SPUR OFF BEECHFIELD RD	U3146 JUNC VALLEY RD - BEECHFIELD ROAD	MICRO ASPHALT	920	2023/24
UC876901	CORS_23_0004	TELLCROFT CLOSE AND ALL SPURS	START	END	REQUIRES REVIEW	550	2023/24
A365	CORS_23_0005	A365 DEVIZES ROAD BOX	JOINT NR THE LEY	THE BROWNINGS / HILL LANE	SURFACING	310	2023/24
B4528	CORS_23_0006	SHOWELL / PATTERDOWN	LACKHAM RBT TO T/LIGHTS BEFORE RAILWAY BR.	LACKHAM RBT TO T/LIGHTS BEFORE RAILWAY BR.	SURFACE DRESSING	1100	2023/24
uc	CORS_23_0007	C183 ALCOMBE TO COUNTY BOUNDARY PART	1/2 WAY ALONG LANE	COUNTY BOUNDARY	SURFACE DRESSING	290	2023/24
A4	CORS_25_0001	HIGHSTREET BOX	A365 TRAFFIC LIGHTS	NORTH JOINT RAILBRIDGE ADJ ENT TO BRUNEL MEWS	SURFACING	680	2023/24
	1	1			ı	1	1
C157	CORS_24_0002	LADBROOK LANE	TRACK BY LADBROOKSIDE FARM	WESTROP XRDS	SURFACE DRESSING	670	2024/25
UC876911	CORS_24_0003	HASTINGS RD CORSHAM	STATION RD	SOUTH ST	INLAY	130	2024/25
UC866909	CORS_24_0004	SOUTHERWICKS	POUND MEAD	END INC SPURS	MICROASPHALT	360	2024/25
UC	CORS_24_0005	FULLER AVENUE AND BRAKSPEAR DRIVE	SPAKMAN LANE	END INC SPURS	MICROASPHALT	470	2024/25
UC866901	CORS_24_0006	POCKERIDGE ROAD	POTLEY LANE	END INC ALL SPURS	INLAY	440	2024/25
UC817112	CORS_24_0007	DONCOMBE LANE / DONCOMBE HILL	COLERNE	NEWLEAZE WOOD	SURFACE DRESSING	2660	2024/25

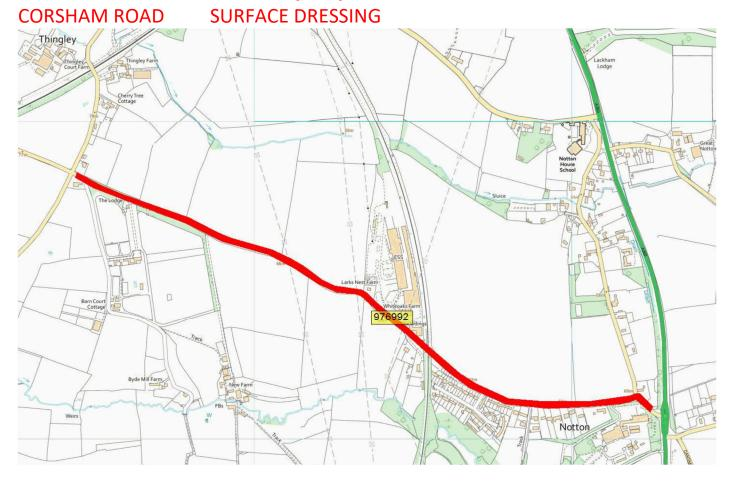
C183	CORS_24_0008	C183 from C4 ALCOMBE TO C152 MIDDLEHILL	MIDDLEHILL	ROAD HILL N OF ALCOMBE	SURFACING	1200	2024/25
B3353	CORS_24_0009	POUND PILL	THE HALL No 10 POUND PILL ALMSHOUSES	PROSPECT	SURFACING	525	2024/25
B4528	CORS_24_0010	PATTERDOWN MELKSHAM RD	R/WAY BRIDGE LIGHTS	PUDDING BROOK	SURFACING	590	2024/25
	•				•		
UC806704 UC816702	CORS_23_0002	DOCTORS HILL AND PROSPECT	30MPH ASHLEY	UC HENLEY LANE	REQUIRES REVIEW	940	2025/26
C150	CORS_24_0001	LACOCK RD CORSHAM	POUND PILL	WESTROP XRDS	SURFACE DRESSING	1180	2025/26
A365	CORS_24_0011	A365 BOX FIVEWAYS TO ATWORTH	5 WAYS JUNCTION JOINT	125 BATH ROAD	CARRIAGEWAY REPAIRS	1700	2025/26
UC	CORS_25_0002	UNCLASS QUARRY HILL TO BEECH ROAD INC BENNETTS HILL	QUARRY HILL	BEECH ROAD	SURFACE DRESSING	670	2025/26
U/C	CORS_25_0003	LANES AROUND THINGLEY	tbc	tbc	EDGE AND SD		2025/26
C4	CORS_25_0004	ROAD HILL CHEYNEY COURT DITTERIDGE	BEN CROSS	C71 SOUTHERNWOOD	SURFACE DRESSING	2950	2025/26
c155	CORS_25_0005	FOLLY LANE LACOCK	A350 LACOCK	WICK LANE	RECONSTRUCT	820	2025/26
UC	CORS_25_0006	BEWLEY LANE	THE WHARF C155 BEWLEY COMMON	NAISH HILL	SURFACE DRESSING	1000	2025/26
UC	CORS_25_0007	NAISH HILL	BEWLAY COMMON	ASH HILL	SURFACE DRESSING	1190	2025/26
UC	CORS_25_0008	EAST STREET LACOCK	HIGH STREET	CHURCH STREET	INLAY	140	2025/26

C36	CORS_26_0001	VALLEY ROAD	POTLEY LANE	B3353 PICKWICK ROAD CORSHAM	SURFACE DRESSING	1070	2026/27
UC	CORS_26_0002	GREENHILL	MOOR BARTON	SPRING LANE	MICROASPHALT	440	2026/27
UC	CORS_26_0003	FURZEHILL	VALLEY RD	POUND MEAD	SURFACE DRESSING	560	2026/27
UC	CORS_26_0004	INGHALLS COTTAGES TO C/L LIDBROOK BRIDGE	INGHALLS COTTAGES	C/L LIDBROOK BRIDGE	SURFACE DRESSING	830	2026/27
UC	CORS_26_0005	TUTTON HILL	URBAN EXTENT	MARKET PLACE	SURFACING	300	2026/27
UC	CORS_26_0006	LOWER RUDLOE LINK ROAD FROM A4	A4 LOWER RUDLOE	RUDLOE	SURFACING	570	2026/27
UC	CORS_26_0007	LANE TO WILGARRUP FARM	GASTARD	WILGARRUP FARM	SURFACE DRESSING	330	2026/27
UC	CORS_26_0008	NAISH HILL HOPE COTTAGE TO QUARRY	HOPE COTTAGE	QUARRY JUNCTION AREA	SURFACING	290	2026/27

A365	CORS_FF_0001	A365 DEVIZES ROAD WEST OF 5WAYS	B3109 (FIVEWAYS)	HENLEY LANE	SURFACING	410	FF	
------	--------------	---------------------------------	------------------	-------------	-----------	-----	----	--

5 year plan
Is continued on the following pages
Note where roads are being surface dressed they will be pre patched in the previous year

### 5 year plan 2022/23





**SURFACING** 

LYPIATT ROAD PART TO HSE 20

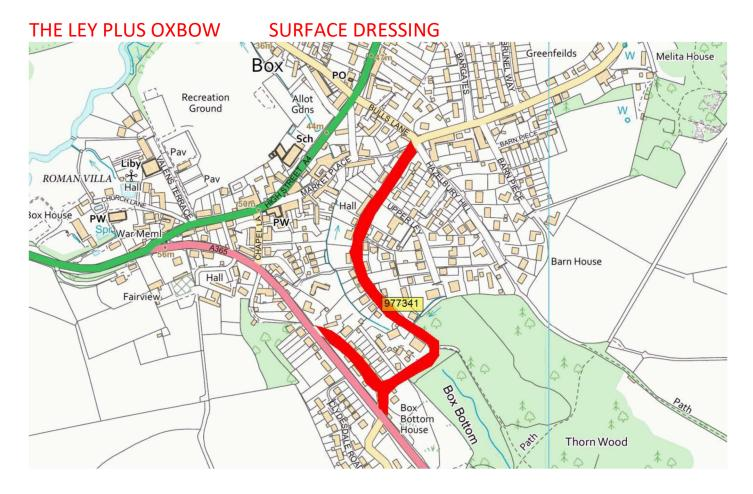
## SPRINGFIELD CLOSE RUDLOE AND ALL SPURS INC GARAGE AREA MICRO ASPHALT

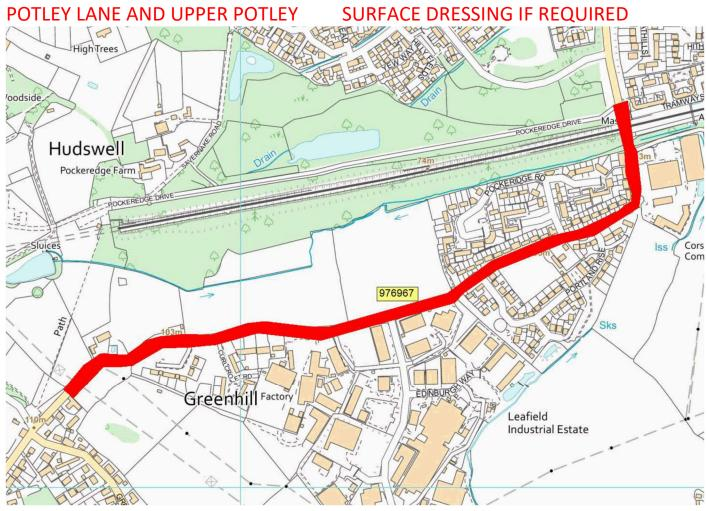


### **BULLS LANE (ONE WAY SECTION)**

### **REQUIRES REVIEW**







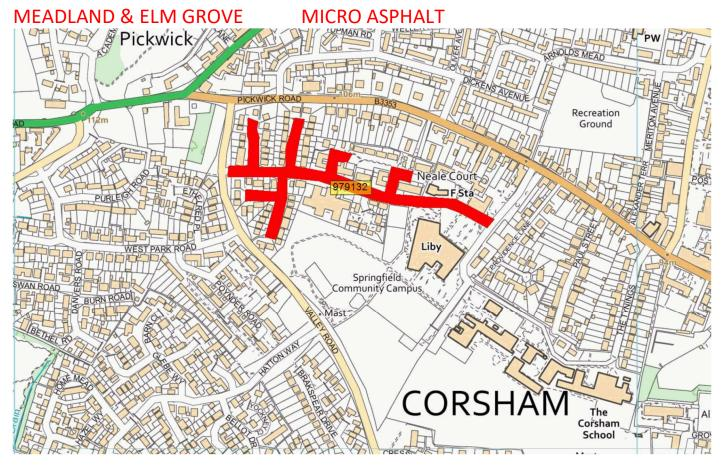


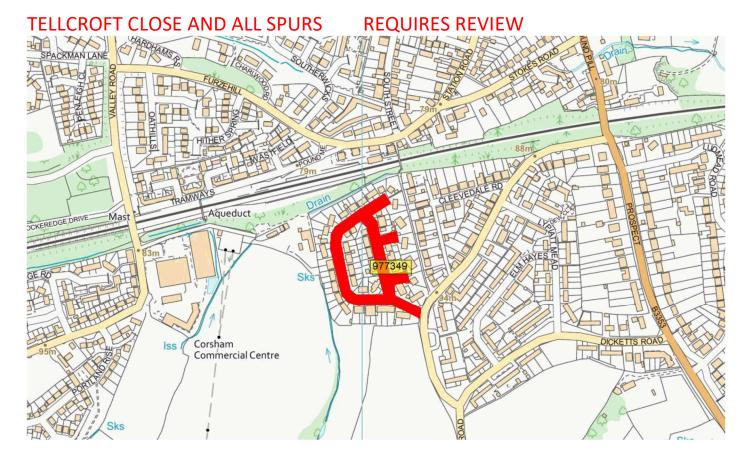
### 5 year plan 2023/24

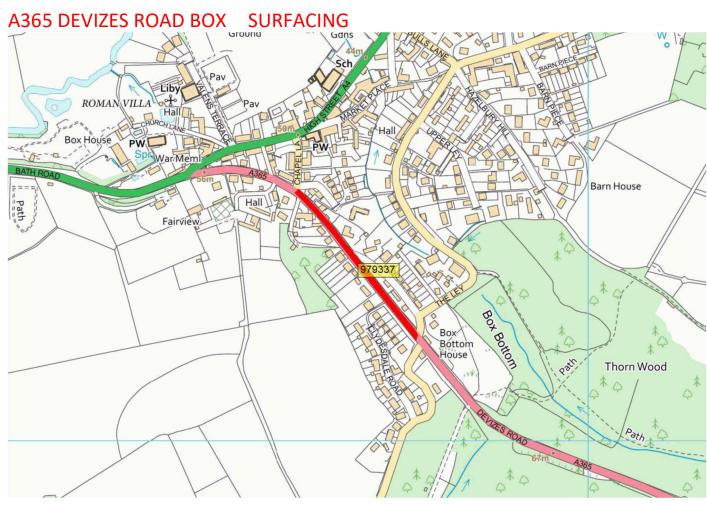
### BROADMEAD SURFACING



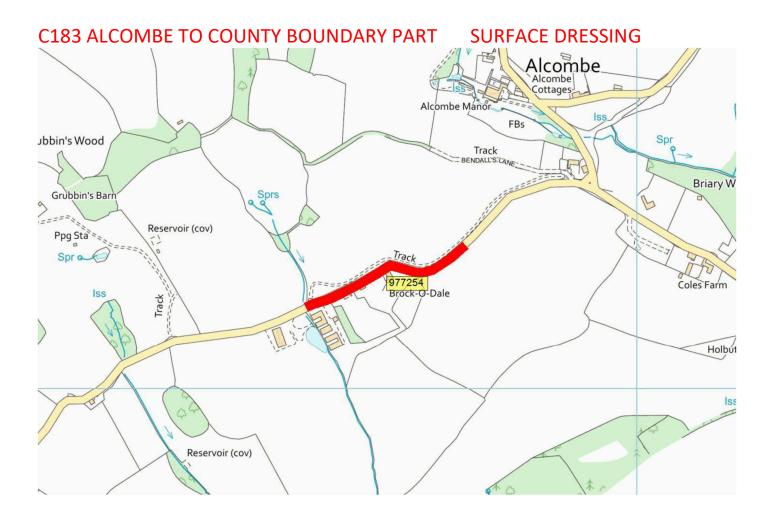
### BEECHFIELD RD AND ALL SPURS BRUNEL CL EAST WEST, KIRBY RD MAYO CL,

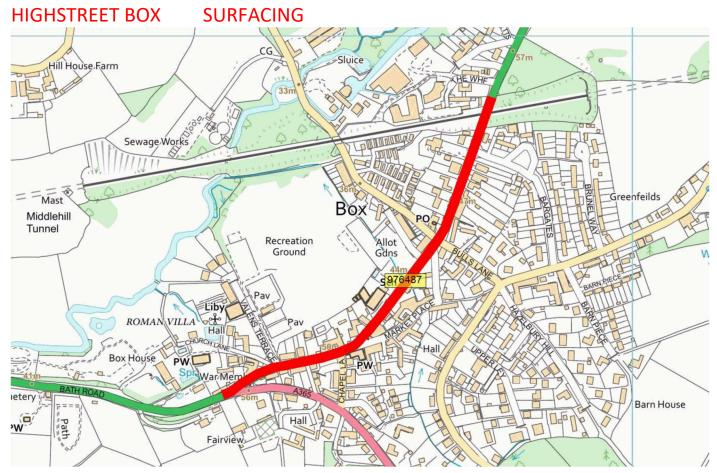








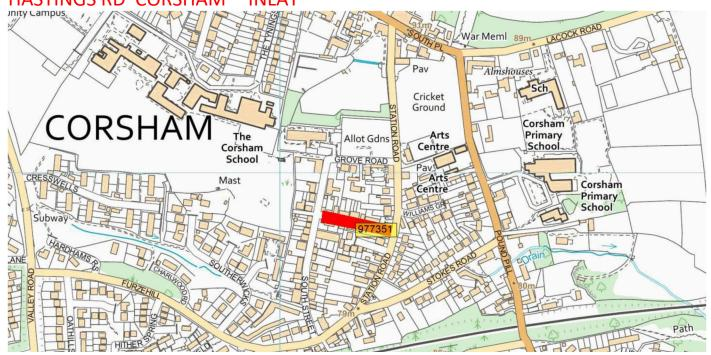




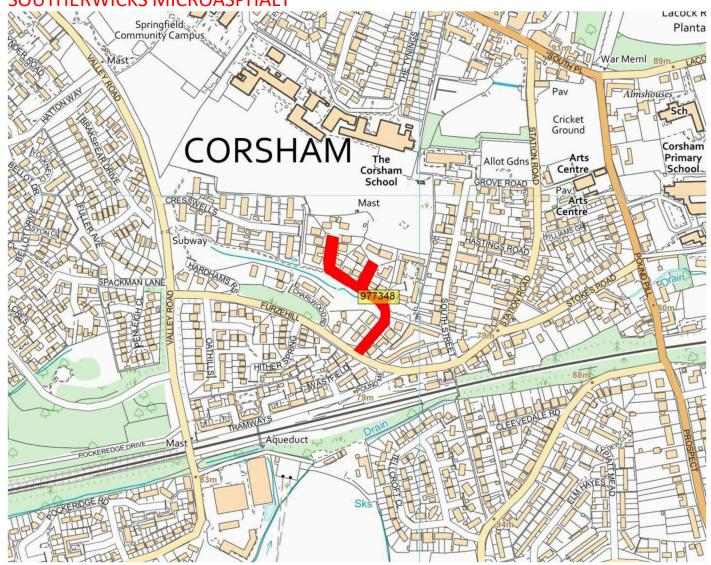
5 year plan 2024/25



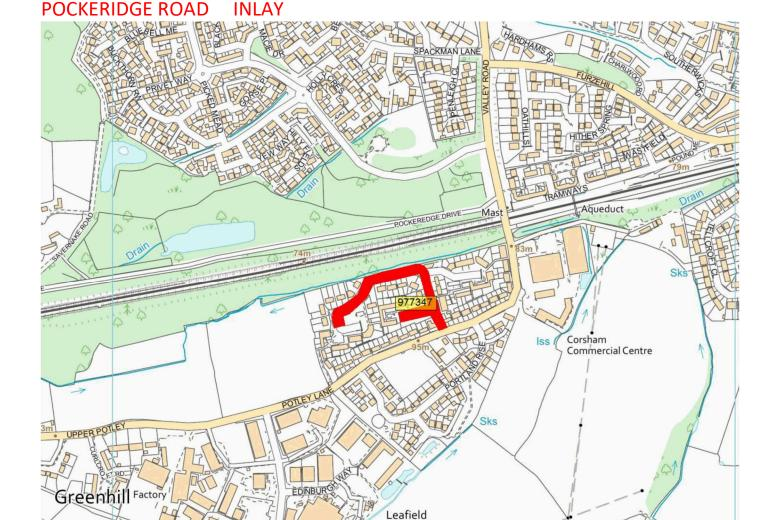
### HASTINGS RD CORSHAM **INLAY**



### SOUTHERWICKS MICROASPHALT

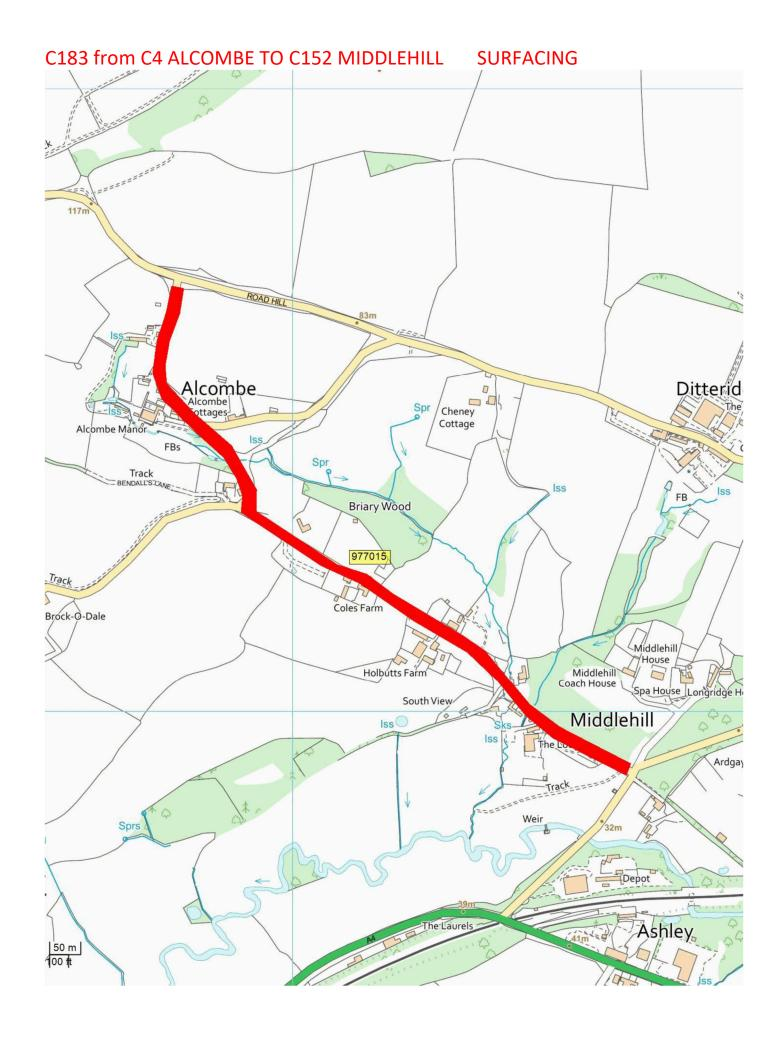


# FULLER AVENUE AND BRAKSPEAR DRIVE MICROASPHALT Springfield Community Campus Mast Crisham School Springfield Springfield Springfield Springfield Corps HAM The Corps HAM School Subway Mast

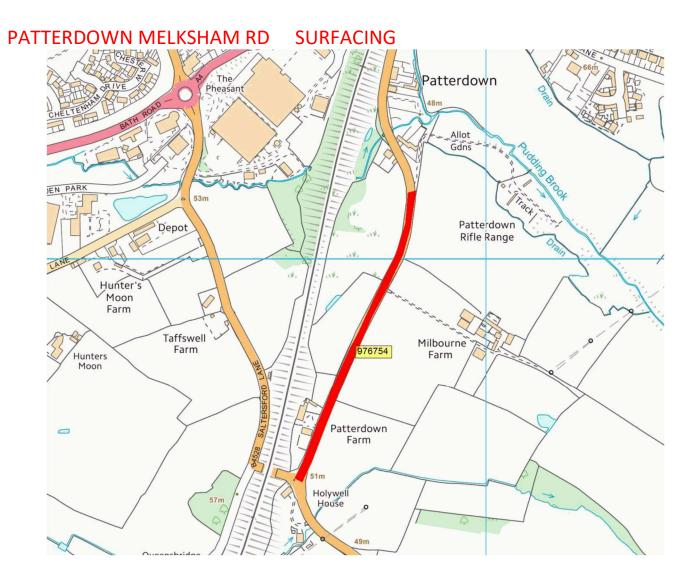


Industrial Estate

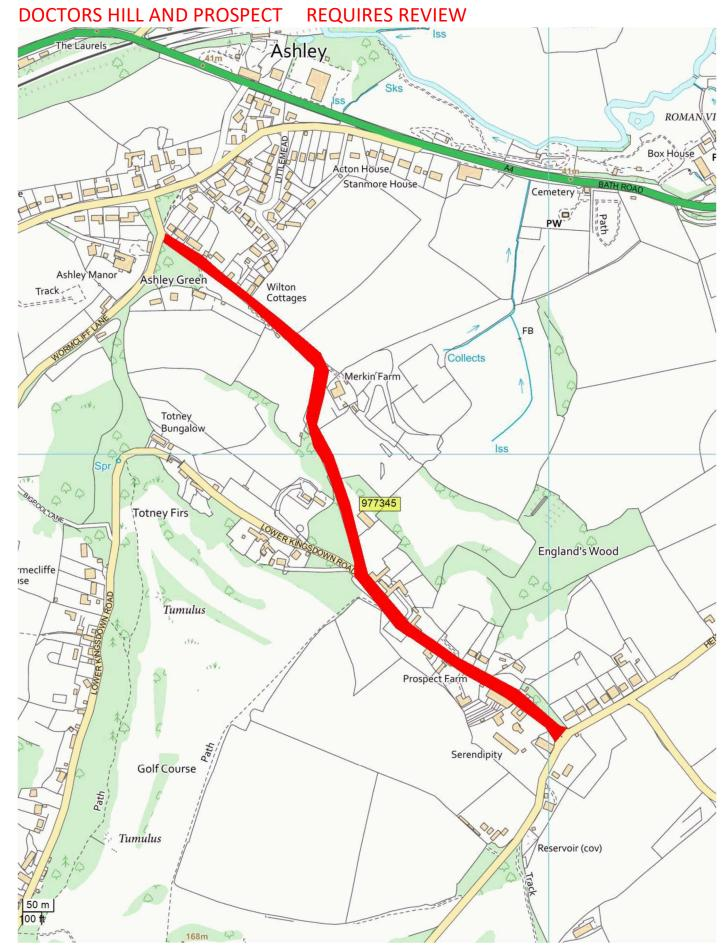
DONCOMBE LANE / DONCOMBE HILL SURFACE DRESSING Reservoir (cov) Northwood Cottage Reservoirs (cov) Northwood Farm 977346 Workings Seven Acres Sluice Track Fountain House REDWOOD:WAY. Drain 50 m Colerne Airfield





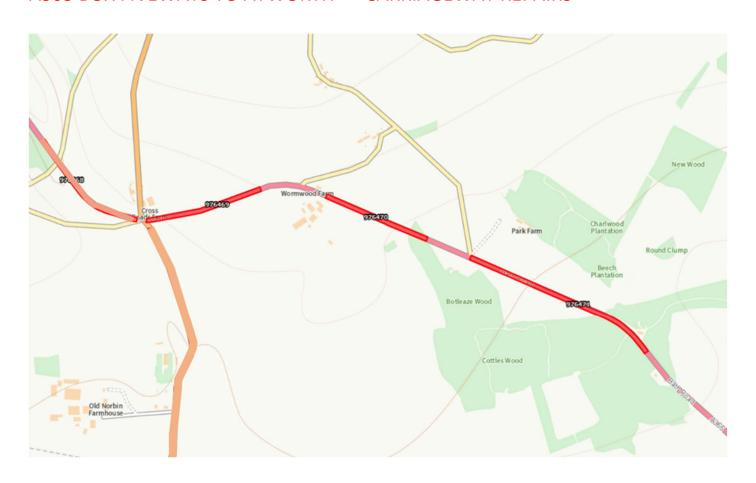


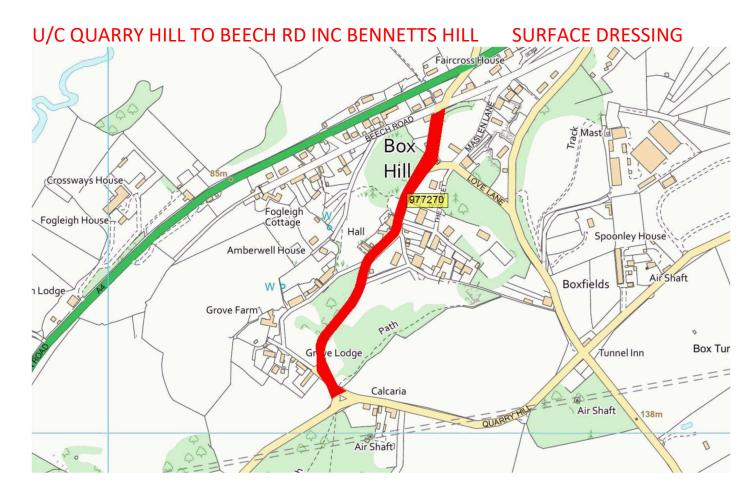
### 5 year plan 2025/26





### A365 BOX FIVEWAYS TO ATWORTH CARRIAGEWAY REPAIRS

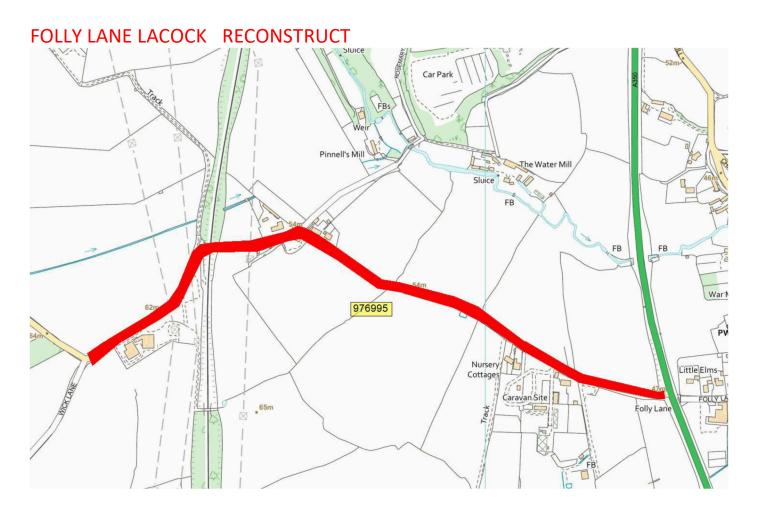




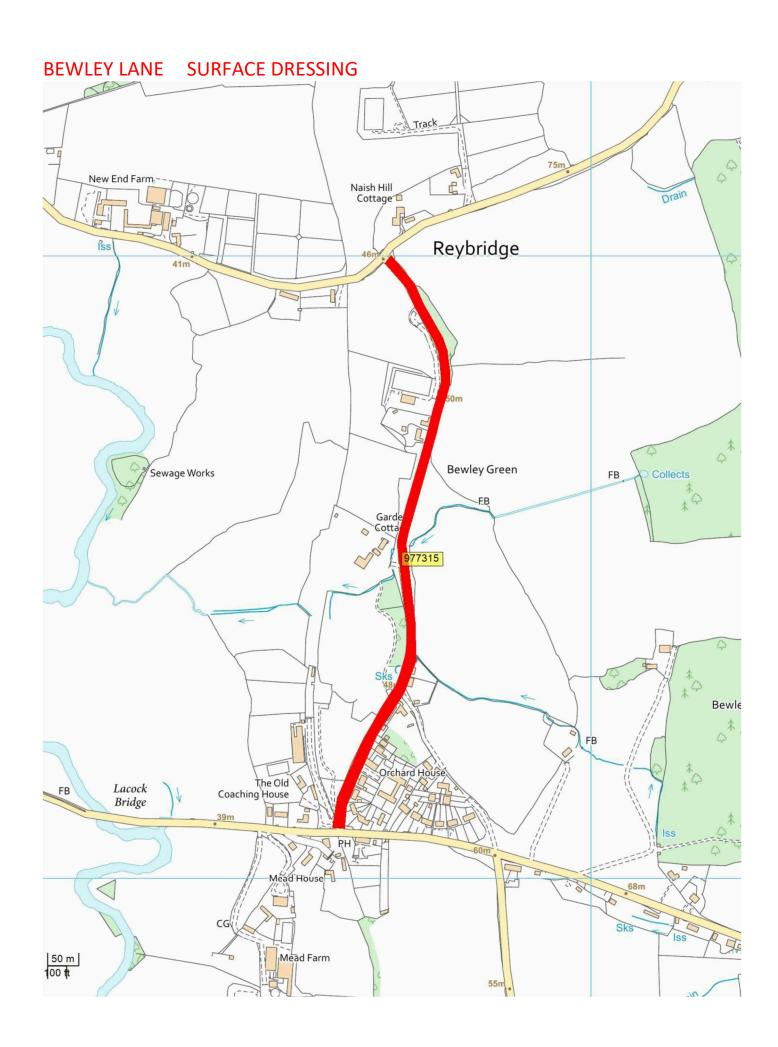
LANES AROUND THINGLEY EDGE AND SD - TBC

ROAD HILL CHEYNEY COURT DITTERIDGE SURFACE DRESSING





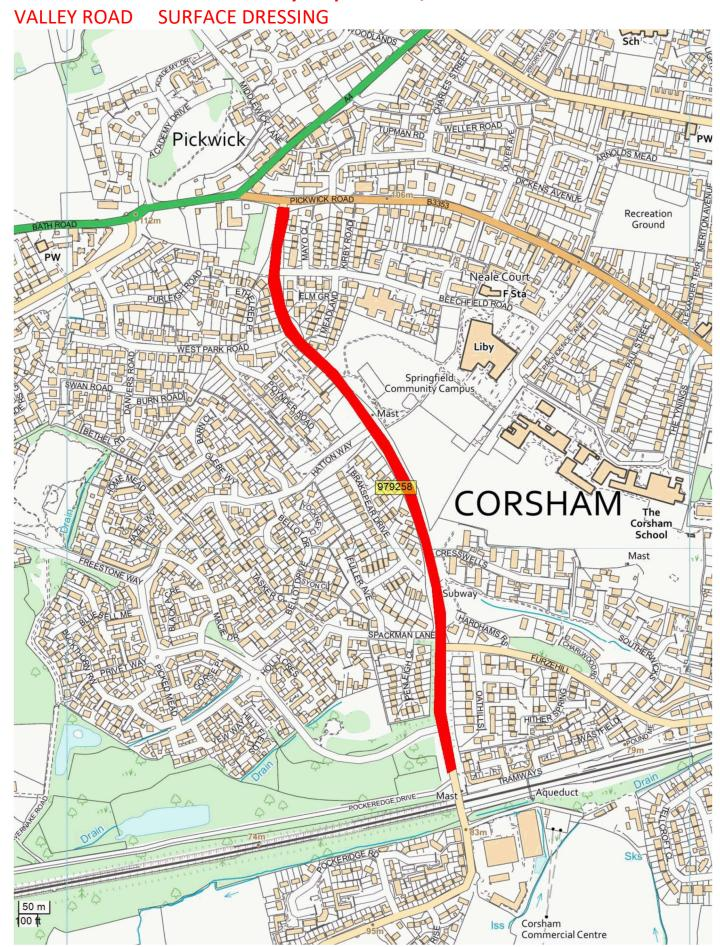




### EAST STREET LACOCK INLAY Gdns Weir he Water Mill Ford The Angel Dairy FB FB Allot Gdns Ų\_ 977344 Lacock Abbey War Meml NPO 1 Cross (remains of) Lacock Lacock Abbey Recreation Ground and remains of Abbey (Augustinian Canonesses founded 1232) Pav Little Elms HITHER WAY 品品品 an/Site Folly Lane 43m Car Park

FB

### 5 year plan 2026/27





### **FURZEHILL SURFACE DRESSING**



